Thurrock Local Plan Taskforce

Thurrock Green & Blue Infrastructure Strategy

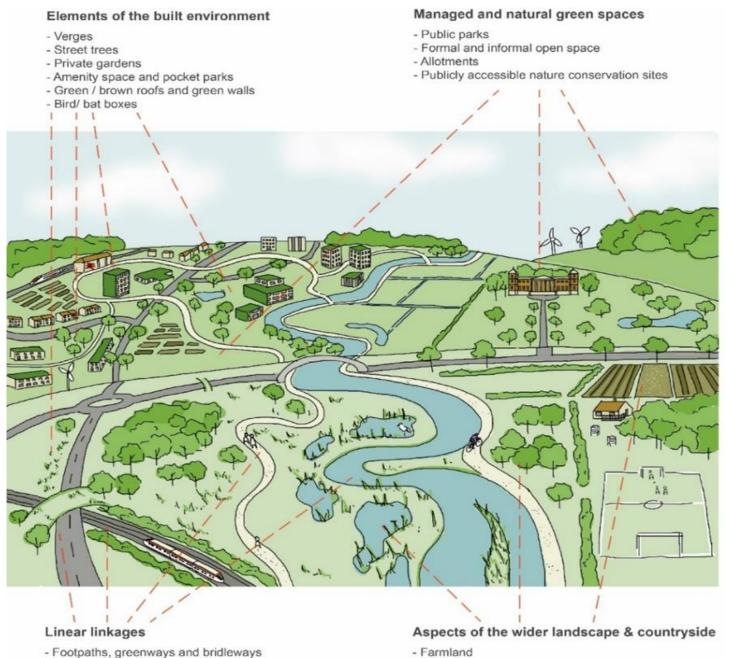
Prepared by LUC Doug McNab 26 July 2022 LUC

Agenda Item 7

Introduction – what is green infrastructure and why is it important?

- Green infrastructure is "A network of multi-functional green and blue spaces and other natural features, urban and rural, which is capable of delivering a wide range of environmental, economic, health and wellbeing benefits for nature, climate, local and wider communities and prosperity."
- Now widely accepted that GBI is critical to support sustainable growth and wider LA objectives such as health & wellbeing, whilst also helping to address the climate and biodiversity crises
- New development has the potential to put pressure on existing GBI but also provides opportunities to enhance existing GBI and deliver new GBI
- Developing a GBI Strategy is therefore important to direct GBI investment to where it can achieve the most benefits for Thurrock

Components of GBI



- Cycle paths and cycle lanes within roads
- Disused railway lines
- Towing paths
- Waterways and river corridors

- Farmland
- Wetlands / floodplains

UC

- Wildlife habitat

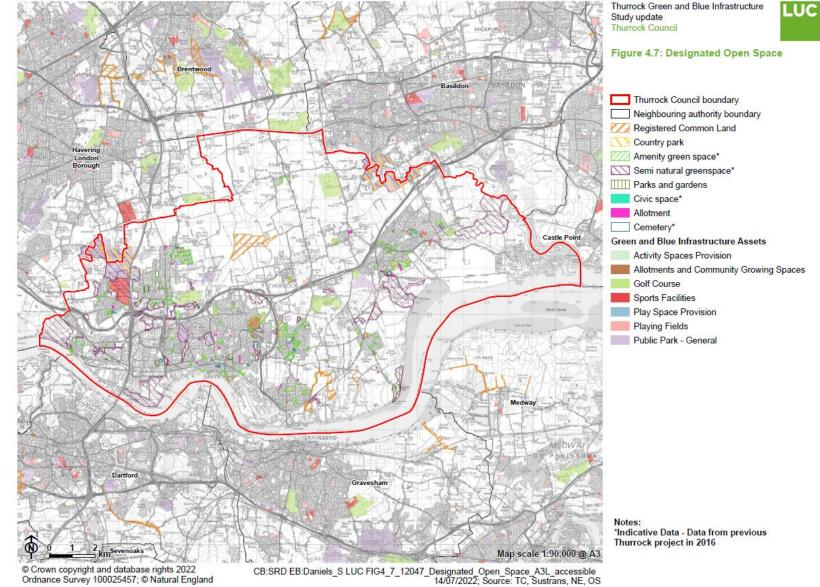
Introduction – what are we doing

LUC

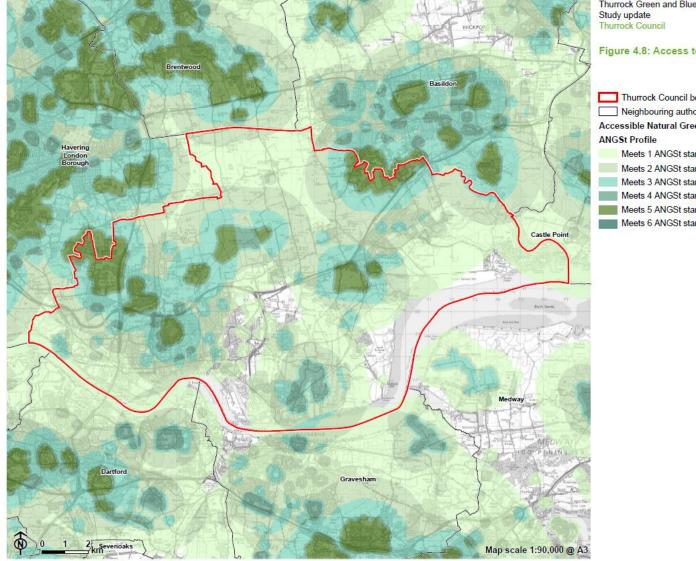
- What we're doing and why
- The draft GBI Strategy and changes since
- GBI in planning policy
- Next steps



The GBI baseline



The GBI baseline



Thurrock Green and Blue Infrastructure



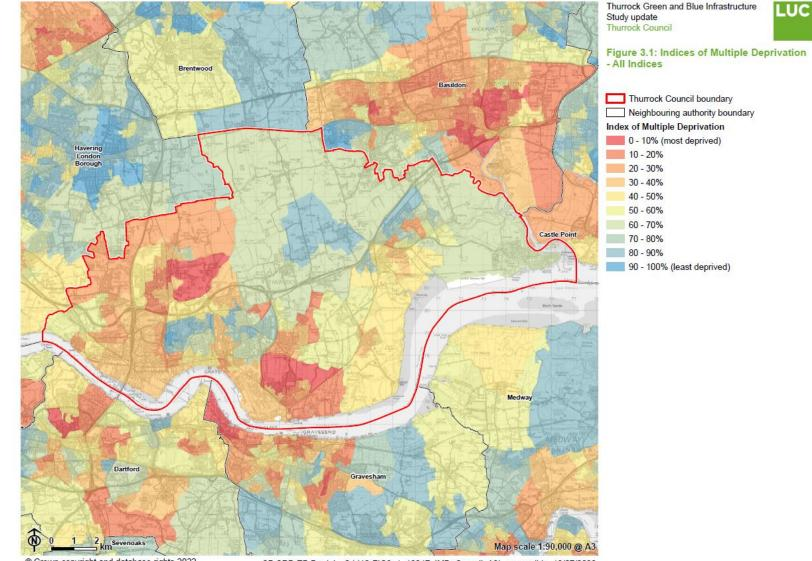
Figure 4.8: Access to Open Space

Thurrock Council boundary Neighbouring authority boundary Accessible Natural Greenspace Meets 1 ANGSt standard Meets 2 ANGSt standards Meets 3 ANGSt standards Meets 4 ANGSt standards Meets 5 ANGSt standards Meets 6 ANGSt standards

LUC | 21/07/2022

© Crown copyright and database rights 2022 CB:SRD EB:Daniels_S LUC FIG4_8_12047_Access_to_Designated_Open_Space_A3L_accessible Ordnance Survey 100025457; © Natural England CB:SRD EB:Daniels_S LUC FIG4_8_12047_Access_to_Designated_Open_Space_A3L_accessible 13/07/2022; Source: TC, NE, OS

The GBI baseline

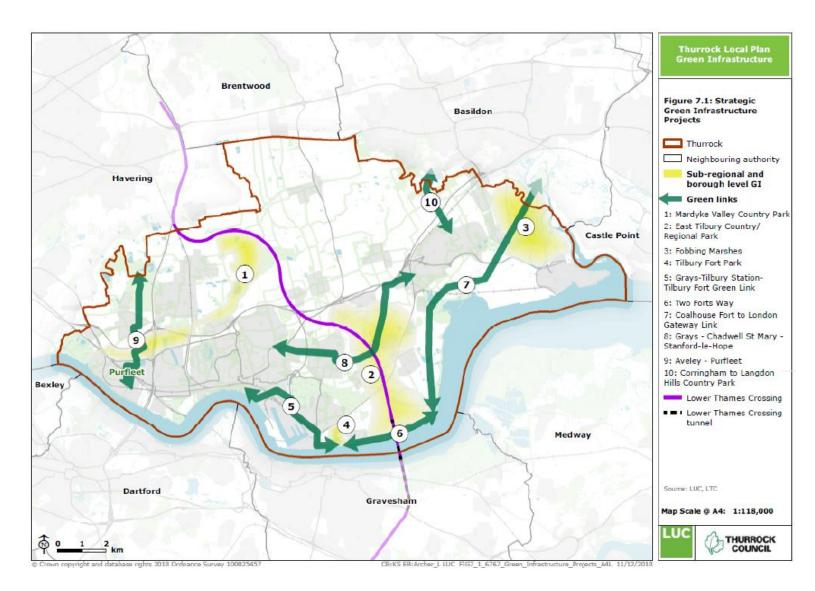


LUC | 21/07/2022

© Crown copyright and database rights 2022 Ordnance Survey 100025457 CB:SRD EB:Daniels_S LUC FIG3_1_12047_IMD_Overall_A3L_accessible 13/07/2022 Source: MHLCG, OS

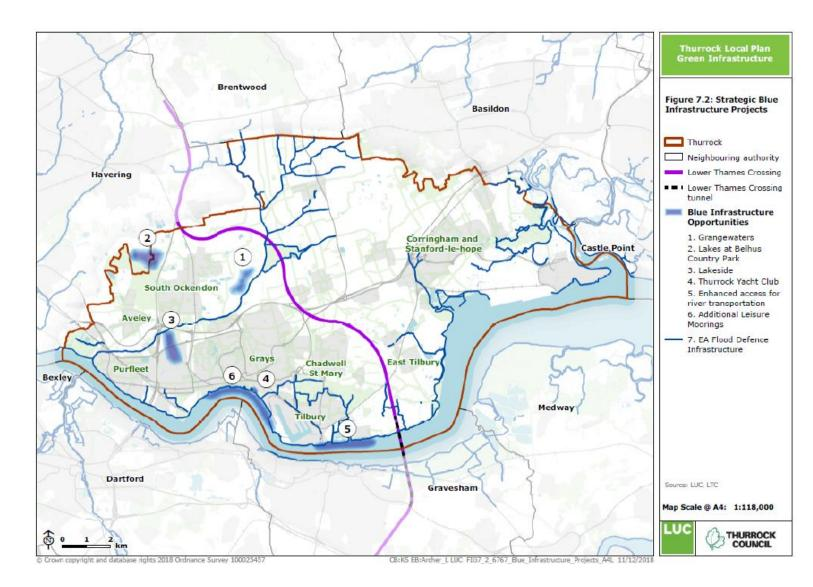


GBI proposals in 2019



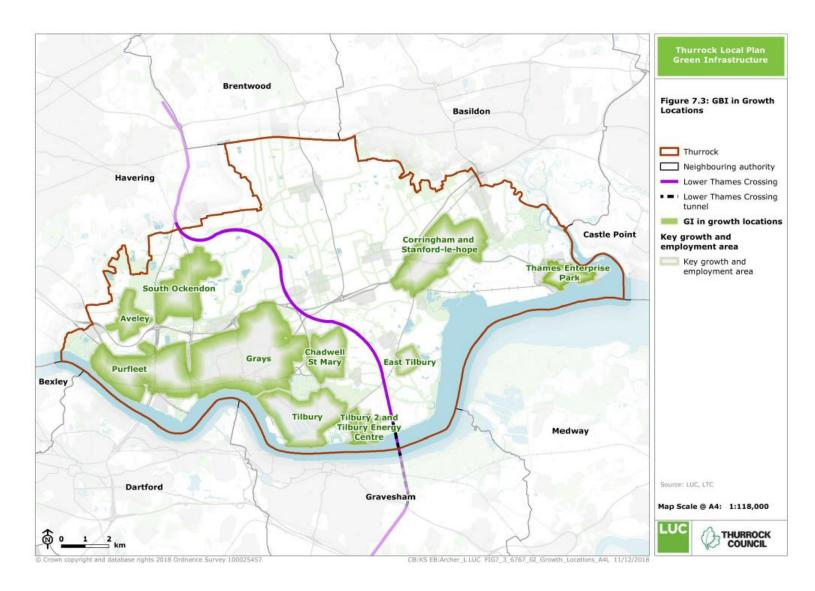


GBI proposals in 2019





GBI proposals in 2019



- 'Mainstreaming' GBI benefits across policy areas e.g. high quality design, sustainable travel, water management, biodiversity, access to open space
- Design guidance and codes masterplanning development sites
- Funding GBI securing developer contributions and external funding
- Longer term maintenance and governance

GBI in planning – next steps

- Stakeholder consultation on GBI strategy and proposed projects
- Align with emerging Local Plan process and other evidence base studies
- Revisit GBI proposals / identify revised priorities for strategic projects
- Make more detailed recommendations, including for:
 - Policy (strategic and site specific for growth locations)
 - Funding (both developer contributions and wider sources)
 - Implementation/governance (including ongoing management/maintenance)

Thurrock Local Plan Taskforce

LUC

Thank you!

Any questions?

Doug McNab Associate Director, Planning P Doug.McNab@landuse.co.uk age 13



This page is intentionally left blank